

How to Play!

- 1. Divide group into 5 teams or less.
- 2. Each team gets a white board, dry erase marker, and eraser.
- 3. Make chart/table to keep score (i.e. Team 1, Team 2, etc.)
- 4. Be sure the PowerPoint is in "presentation" or "slide show" mode and present the topics to the group.
- 5. First team chooses a category and number of points, the facilitator clicks on the corresponding link to reveal the question.
- 6. The team responds to the challenge on the white board (decide how much time you would like to give them to discuss the answer). NOTE: to keep all teams engaged throughout the game, invite all teams to answer/respond on their white boards to earn bonus points.
- 7. Click once to reveal the answer.
- 8. Click on the yellow "Go" button to return to the categories.
- 9. Next team goes, and so forth until you have played enough rounds within the time limit.





| | HIIIIII NEEZ | a sim Month | | | |
|-----|--------------|-----------------------|--------------------------|----------------------------|-----------------|
| Gen | neral DART | DART's Silver Line | Construction Safety Tips | General DART True/False | Safety Signs |
| 1 | 200 | 200 | 200 | <u>200</u> | <u>200</u> |
| 4 | <u>400</u> | <u>400</u> | <u>400</u> | <u>400</u> | <u>400</u> |
| _ | <u>600</u> | <u>600</u> | <u>600</u> | <u>600</u> | <u>600</u> |
| | <u>800</u> | 800 | 800 | 800 | <u>800</u> |
| 1 | <u> 1000</u> | <u>1000</u> | <u>1000</u> | <u>1000</u> | <u>1000</u> |

DART for 200

Name 2 colors on DART Buses and Logo.



let's go.





DART for 400

Name 2 types of transportation DART provides.





Buses and Trains





DART for 600

How many miles of Light Rail does DART have?

- A. 64 miles
- B. 93 miles
- C. 115 miles
- D. 126 miles





B. 93 miles







DART for 800

Besides the Light Rail, what other train can you ride that will take you to Ft. Worth?





TRE Trinity Railway Express







DART for 1000

Name all current DART Rail Lines.





Red, Blue, Green, Orange







Silver Line for 200

When will the **Silver Line** be completed?





December 2022







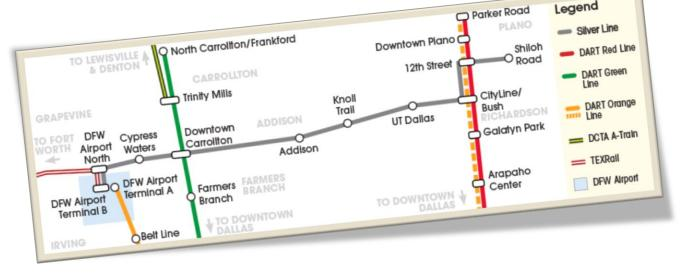
Silver Line for 400

Name one city the Silver Line will pass through.





Addison, Carrollton, Coppell, Dallas, Grapevine, Plano, Richardson







Silver Line for 600

Will the Silver Line stop at the University of Texas at Dallas (UTD)?





Yes







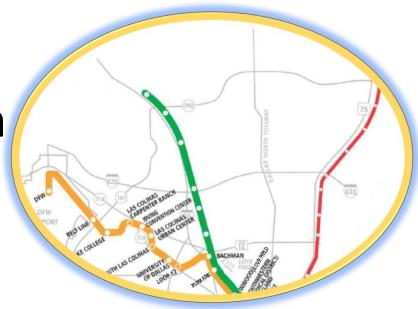
Silver Line for 800

Which 3 DART Rail Lines will the Silver Line connect?





Red, Orange, Green







Silver Line for 1000

What other transportation will the Silver Line connect to?





Trinity Metro's TEXRail







Construction Tips for 200

Look up, stay alert. What kinds of things can be distracting?





Phones, video games, other electronic devices







Construction Tips for 400

What is one type of vehicle you may see during construction?





Bulldozers, dump trucks, other construction vehicles







Construction Tips for 600

Name 2 things at construction zones that are there to protect you.





Construction fencing, traffic cones, crosswalks, signs







Construction Tips for 800

Why do you need to cross only at designated crosswalks?






For safety: construction vehicles make sudden stops and wide turns







Construction Tips for 1000

Why do you need to make eye contact with construction vehicles?





To be sure they see you.







True/False for 200

DART stands for Dallas Area Rapid Transit.





True







You should play in construction zones because all the hills of dirt are fun.





False







Removing an earbud or turning down the volume can help you hear dangers like construction vehicles.





True







The Silver Line will connect the Red, Orange, and Green Lines. At DFW Airport, the Silver Line will connect to TEXRail.





True





One city the Silver Line will pass through is Rowlett.





False













Rail Road Crossing Look for trains











<u>This Photo</u> by Unknown Author is licensed under <u>CC BY-SA-NC</u>



No Parking allowed













Do not enter, the road is closed











This Photo by Unknown Author is licensed under CC BY



Only construction workers are allowed in that area













The area is closed, follow the signs to get through









Contact

DART Transit Education Program jlennon@dart.org





